NOTICE!!

These documents have been scanned!

Do not place un-scanned documents beneath this notice!

Do not remove this notice from this file!

GPO Jacket No. 560-102 Print Order 61540 Rise Business Services, LLC Job=AZ15 5/16/2019

Box Number= AZ15054

Claim Begin-End: AMC411899-AMC411899

1 Initial Receipt



AZ15054-3 AMC411759-AMC412495

United States Department of the Interior Bureau of Land Management LANDS/RECREATION & PLANNING		Receipt
ONE N CENTRAL AVE PHOENIX, AZ 85004 -2203 Phone: 602-417-9200	No:	2457382
Transaction #: 2533427 Date of Transaction: 11/04/2011	ENTERED	NTO COMPUTER
CUSTOMER:	DEC 0	7 2011 03
MIKE STRUCKMEIER PO BOX 1318 WESTPORT,WA 98595-1318 US		

LINE #	QTY	DESCRIPTION	REMARKS	UNIT PRICE	TOTAL
1	1.00	LOCATABLE MINERALS / MINING CLAIMS- NEW,UNADJUD, ONE OR MORE AUTH NOS / NEW MINING CLAIM PROCESSING FEE \$15 CASES: AMC411899/\$15.00		- n/a -	15.00
2		LOCATABLE MINERALS / MINING CLAIMS- NEW,UNADJUD, ONE OR MORE AUTH NOS / NEW MINING CLAIM LOCATION FEE \$34 CASES: AMC411899/\$34.00		- n/a -	34.00
3		LOCATABLE MINERALS / MINING CLAIMS- NEW,UNADJUD, ONE OR MORE AUTH NOS / NEW MINING CLAIM MAINT FEE \$140 CASES: AMC411899/\$140.00		- n/a -	140.00
			ТОТА	L:	\$189.00

		PAYMENT INFORMATION		
1	AMOUNT:	189.00	POSTMARKED:	11/02/2011
	TYPE:	CHECK	RECEIVED:	11/04/2011
	CHECK NO:	19196993564		
	NAME:	STRUCKMEIER, MIKE PO BOX 1318		
		WESTPORT WA 98595-1318 US	· · · · · · · · · · · · · · · · · · ·	

REMARKS	

NOTICE!!

These documents have been scanned!

Do not place un-scanned documents beneath this notice!

Do not remove this notice from this file!

GPO Jacket No. 560-102 Print Order 61540 Rise Business Services, LLC Job=AZ15 5/16/2019

Box Number= AZ15054

Claim Begin-End: AMC411899-AMC411899

2 Correspondence

AZ15054-3 AMC411759-AMC412495

NO DOCUMENTS FOUND

NO DOCUMENTS FOUND NO DOCUMENTS FOUND

NOTICE!!

These documents have been scanned!

Do not place un-scanned documents beneath this notice!


Do not remove this notice from this file!

GPO Jacket No. 560-102 Print Order 61540 Rise Business Services, LLC Job=AZ15 5/16/2019

Box Number= AZ15054

Claim Begin-End: AMC411899-AMC411899

3 Transfers





AZ15054-3 AMC411759-AMC412495

NO DOCUMENTS FOUND

NO DOCUMENTS FOUND NO DOCUMENTS FOUND

NOTICE!!

These documents have been scanned!

Do not place un-scanned documents beneath this notice!

Do not remove this notice from this file!

GPO Jacket No. 560-102 Print Order 61540 Rise Business Services, LLC Job=AZ15 5/16/2019

Box Number= AZ15054

Claim Begin-End: AMC411899-AMC411899

4 Miscellaneous



AZ15054-3 AMC411759-AMC412495

Brown, Pauline

From: Sent: To: Subject: joni struckmeier <joni@goldeneagletradingpost.com> Wednesday, December 28, 2011 9:27 AM Brown, Pauline AMC#411899

Hello Pauline, Here is the information you requested for AMC#411899

Address for Denny Ring po box 803 Westport, WA 98595

La Paz County Recording # 2011-04533

thank you, Mike Struckmeier and Denny Ring

Called Mike's. @ 7:35A 360-268-1712 Address for D.R.ing + converge Rec #

12/28/11 Milke S-talled with Constrated and Address for D. Pris, Sending Emil My 19to Confirm

NOTICE!!

These documents have been scanned!

Do not place un-scanned documents beneath this notice!

Do not remove this notice from this file!

GPO Jacket No. 560-102 Print Order 61540 Rise Business Services, LLC Job=AZ15 5/16/2019

Box Number= AZ15054

Claim Begin-End: AMC411899-AMC411899

5 Annual Filings



AZ15054-3 AMC411759-AMC412495

CBS Receipt: 4541623

Printed For Lead File # AMC411899

Agency Tracking ID: 1566580212

Assessment Year: 2020


Paid On: 8/23/2019

Number of BLM Serial Nr: 1 Total Amount Paid: \$165.00

BLM Serial No	Lead File No	Amount Paid
AMC411899	AMC411899	\$165.00

Page 181 Of 216

United States Department of the Interior Bureau of Land Management BUSINESS & SUPPORT SVCS DIV ONE N CENTRAL AVE SUITE 800 PHOENIX, AZ 85004 -4427 Phone: 602-417-9200



Transaction #: 4662582 Date of Transaction: 08/23/2019

CUSTOMER:

MICHAEL F STRUCKMEIER P O BOX 1318 WESTPORT,WA 98595 US

LINE #	QTY	DESCRIPTION	REMARKS	UNIT PRICE	TOTAL
1	1.00	LOCATABLE MINERALS / MINING CLAIMS- NOT NEW-UNADJUD,ONE AUTH NO. ONLY / MINING CLAIM MONEY RECEIVED CASES: AMC411899/\$165.00		- n/a -	165.00
			TOTA	AL:	\$165.00

	and the second second second	PAYMENT INFORMATIO	N	
NOTE: It	tems will appear on	credit card statement as "BLM O M	Ining Claim".	
1	AMOUNT:	165.00	POSTMARKED:	N/A
	TYPE:	CREDIT CARD	RECEIVED:	08/23/2019
	NAME:	MICHAEL F STRUCKMEIER P O BOX 1318 WESTPORT WA 98595 US		-
	CARD NO:	XXXXXXXXXXXX0361	AUTH CODE:	03829A
	NAME ON CARD:	MICHAEL F STRUCKMEIER		
2	SIGNATURE:	INTERNET		

REMARKS

* 4

DEPARTMENT OF THE INTERIOR BUREAU OF LAND MANAGEMENT MINING CLAIMS MC Maintenance Fees Paid Through the BLM Pay Portal (by Date Paid)

Page 89 Of 723

CBS Receipt: 4242169

Agency Tracking ID: 1534956608 Assessment Year: 2019 Paid On: 8/22/2018 Printed For Lead File # AMC411899

Number of BLM Serial Nr: 1 Total Amount Paid: \$155.00

Claim Name	BLM Serial No	Lead File No	Amount Paid
DUTCHMAN #3	AMC411899	AMC411899	\$155.00

NO WARRANTY IS MADE BY BLM FOR USE OF THE DATA FOR PURPOSES NOT INTENDED BY BLM

United States Department of the Interior Bureau of Land Management BUSINESS & SUPPORT SVCS DIV		Receipt	
ONE N CENTRAL AVE SUITE 800 PHOENIX, AZ 85004 -4427 Phone: 602-417-9200	No:	4242169	
Transaction #: 4357599			
Date of Transaction: 08/22/2018			
CUSTOMER:			
MICHAEL F STRUCKMEIER BOX 1318			
WESTPORT,WA 98595 US			

LINE #	QTY	DESCRIPTION	REMARKS	UNIT PRICE	TOTAL
1	1.00	LOCATABLE MINERALS / MINING CLAIMS- NOT NEW-UNADJUD,ONE AUTH NO. ONLY / MINING CLAIM MONEY RECEIVED CASES: AMC411899/\$155.00		- n/a -	155.00
			ΤΟΤ	AL:	\$155.00

	PAYMENT INFORMATION					
NOTE: It	tems will appear on	credit card statement as "BLM O Minir	ng Claim".			
1	AMOUNT:	155.00	POSTMARKED:	N/A		
	TYPE:	CREDIT CARD	RECEIVED:	08/22/2018		
		MICHAEL F STRUCKMEIER BOX 1318 WESTPORT WA 98595 US				
	CARD NO:	XXXXXXXXXXXXX0361	AUTH CODE:	07030A		
	NAME ON CARD:	MICHAEL F STRUCKMEIER				
	SIGNATURE:					

REMARKS

This receipt was generated by the automated BLM Collections and Billing System and is a paper representation of a portion of the official electronic record contained therein.

https://ilmocop0ap933.blm.doi.net/cgibin/cbsp/zorder_search?screen_mode=RECEIPT 8/

DEPARTMENT OF THE INTERIOR BUREAU OF LAND MANAGEMENT MINING CLAIMS MC Maintenance Fees Paid Through the BLM Pay Portal

CBS Receipt: 3943398

Printed For Lead File #AMC411899

Claim Name DUTCHMAN #3	AMC411899	AMC411899	\$155.00
	BLM Serial No	Lead File No	Amount Paid
Assessment Year: 2018 Paid On: 08/17/2017		Total Amount Paid:	
Agency Tracking ID: 1502989764		Number of BLM Seri	ial Nr: 1

NO WARRANTY IS MADE BY BLM FOR USE OF THE DATA FOR PURPOSES NOT INTENDED BY BLM

United States Department of the Interior Bureau of Land Management BUSINESS & SUPPORT SVCS DIV ONE N CENTRAL AVE SUITE 800 PHOENIX, AZ 85004 -4427 Phone: 602-417-9200

Receipt

No:

3943398

Transaction #: 4053078 Date of Transaction: 08/17/2017

CUSTOMER:

STRUCKMEIER MIKE PO BOX 1318 WESTPORT,WA 98595 US

LINE #	QTY	DESCRIPTION	REMARKS	UNIT PRICE	TOTAL
1	1.00	LOCATABLE MINERALS / MINING CLAIMS- NOT NEW-UNADJUD,ONE AUTH NO. ONLY / MINING CLAIM MONEY RECEIVED CASES: AMC411899/\$155.00		- n/a -	155.00
			TOT	AL:	\$155.00

	PAYMENT INFORMATION							
NOTE: It	ems will appear on o	credit card statement as "BLM O Mining	Claim".					
1	AMOUNT:	155.00	POSTMARKED: N/A					
	TYPE:	CREDIT CARD	RECEIVED: 08/17/2017					
	NAME:	STRUCKMEIER MIKE Po Box 1318 Westport Wa 98595 US						
	CARD NO:	XXXXXXXXXXXX0361	AUTH CODE: 05290A					
	NAME ON CARD:	STRUCKMEIER MIKE						
	EXPIRES:	10/2019						
	SIGNATURE:							

REMARKS

411899

UNITED STATES DEPARTMENT OF THE INTERIOR BUREAU OF LAND MANAGEMENT

CREDIT CARD PAYMENT For Mining Claim Maintenance Fee

THIS IS A CHANGE OF ADDRESS

• •

TELEPHONE SUBMISSION – ACCURACY OF THE BELOW INFORMATION IS THE RESPONSIBILITY OF THE CLAIMANT/OWNER

x 155.00 Each \$ 155 Total Charged A (INITIALS)		2016 AUG 30 A 10 PHOENIX: ARIZOI
# of Claim/Site x 155.00 Each		2016 PHO
	DATE STAMP	
	TCHMAN 3	
AMC NUMBER CLAIM		
Other (Include Name o	and Mailing Address);	
SEND RECEIPT TO Above address		
CITY <u>WESTPORT</u> PHONE # <u>360</u> - <u>268</u> 1	STATE <u>WA</u> ZIP 7/2	9859

United States Department of the Interior Bureau of Land Management DIV OF LANDS, MINRLS & ENERGY ONE N CENTRAL AVE PHOENIX, AZ 85004 -4427 Phone: 602-417-9200

Receipt

No:

3646587

Transaction #: 3750571 **Date of Transaction:** 08/30/2016

CUSTOMER:

MIKE STRUCKMEIER PO BOX 1318 WESTPORT,WA 98595-1318 US

LINE #	QTY	DESCRIPTION	REMARKS	UNIT PRICE	TOTAL		
1	1.00	LOCATABLE MINERALS / MINING CLAIMS- NOT NEW-UNADJUD,ONE AUTH NO. ONLY / MINING CLAIM MONEY RECEIVED CASES: AMC411899/\$155.00	2017 MAINT (1)	- n/a -	155.00		
	TOTAL: \$155.00						

	PAYMENT INFORMATION							
NOTE: It	ems will appear on o	credit card statement as "Bureau of Land	Mgmt CO".					
1	AMOUNT:	155.00	POSTMARKED: N/A					
	TYPE:	CREDIT CARD	RECEIVED: 08/3	30/2016				
	NAME:	STRUCKMEIER, MIKE PO BOX 1318 WESTPORT WA 98595-1318 US						
	CARD NO:	XXXXXXXXXXX0361	AUTH CODE: 054	88A				
	NAME ON CARD:	MICHAEL F STRUCKMEIER						
	EXPIRES:	10/2016						
	SIGNATURE:							

REMARKS

.

DEPARTMENT OF THE INTERIOR BUREAU OF LAND MANAGEMENT MINING CLAIMS MC Maintenance Fees Paid Through the BLM Pay Portal

CBS Receipt: 3377902 Printed For Lead File # AMC411899 Agency Tracking ID: 1440606448 Number of BLM Serial Nr: 1 Assessment Year: 2016 Number of BLM Serial Nr: 1 Paid On: 08/26/2015 Total Amount Paid: \$155.00 Claim Name BLM Serial No Lead File No Amount Paid DUTCHMAN #3 AMC411899 \$155.00

NO WARRANTY IS MADE BY BLM FOR USE OF THE DATA FOR PURPOSES NOT INTENDED BY BLM

.

1

United States Department of the Interior Bureau of Land Management BUSINESS & SUPPORT SVCS DIV ONE N CENTRAL AVE SUITE 800 PHOENIX, AZ 85004 -4427 Phone: (602) 417-9200

Receipt

No:

3377902

Transaction #: 3476154 Date of Transaction: 08/26/2015

CUSTOMER:

MICHAEL F STRUCKMEIER BOX 1318 WESTPORT,WA 98595 US

LINE #	QTY	DESCRIPTION	REMARKS	UNIT PRICE	TOTAL	
1	1.00	LOCATABLE MINERALS / MINING CLAIMS- NOT NEW-UNADJUD,ONE AUTH NO. ONLY / MINING CLAIM MONEY RECEIVED CASES: AMC411899/\$155.00		- n/a -	155.00	
	TOTAL: \$155					

	PAYMENT INFORMATION						
NOTE: It	ems will appear on o	credit card statement as "BLM O Mining	Claim".				
1	AMOUNT:	155.00	POSTMARKED:	N/A			
	TYPE:	CREDIT CARD	RECEIVED:	08/26/2015			
		MICHAEL F STRUCKMEIER BOX 1318 WESTPORT WA 98595 US					
	CARD NO:	XXXXXXXXXXXX0361	AUTH CODE:	08981A			
	NAME ON CARD:	MICHAEL F STRUCKMEIER					
	EXPIRES:	10/2016					
	SIGNATURE:						

REMARKS

411894

UNITED STATES DEPARTMENT OF THE INTERIOR BUREAU OF LAND MANAGEMENT

CREDIT CARD PAYMENT For Mining Claim Maintenance Fee

THIS IS A CHANGE OF ADDRESS				
TELEPHONE SUBMISSION - ACCURACY OF THE BELOW INFO	RMATION IS THE RESPONSIBILITY OF THE	E CLAIMAI	NT/OWN	ER
NAME	ICK MEICY			
Address $BOX 1318$	A	~		
CITY Westport	STATE ZIP	9	85	95
PHONE # 360 - 368-1-	712			
SEND RECEIPT TO Above address	?			
Other (Include Name and M	alling Adaress).			
	s			
AMC NUMBER CLAIM/SIT	E NAME			
AUG 2 8 2014				
By:	DATE STAMP			
/ # of Claim/Site				
x 155.00 Each		PHOENIX.	2014 AUG	
\$ 155 Total Charged Million		EN I	AUG	AZS
		X. A	25	TAT
receipt # 3/1/790		RIZ	υ	EO
		, ARIZOMA	P : 02	STATE OFFICE
		1	12	Ē
***** FOR OFFICIA	AL USE ONLY *****	NA BUNING COMPANY		
DATE INITIALS	VERIFIED			

United States Department of the Interior Bureau of Land Management LANDS/RECREATION & PLANNING ONE N CENTRAL AVE PHOENIX, AZ 85004 -2203 Phone: 602-417-9200

Receipt

No:

3111790

Transaction #: 3203497 Date of Transaction: 08/25/2014

ENTERED INTO COMPUTER

CUSTOMER:

MIKE STRUCKMEIER PO BOX 1318 WESTPORT,WA 98595-1318 US

LINE #	QTY	DESCRIPTION	REMARKS	UNIT PRICE	TOTAL	
1	1.00	· · · · · · · · · · · · · · · · · · ·	MAINT 2015/1	- n/a -	155.00	
	TOTAL: \$155.0					

	PAYMENT INFORMATION							
NOTE: I	tems will appear on	credit card statement as "Bureau of Land	Mgmt CO".					
1	AMOUNT:	155.00	POSTMARKED:	N/A				
	TYPE:	CREDIT CARD	RECEIVED:	08/25/2014				
		STRUCKMEIER, MIKE PO BOX 1318 WESTPORT WA 98595-1318 US						
	CARD NO:	XXXXXXXXXXXX0361	AUTH CODE:	025627				
	NAME ON CARD:	MIKE STRUCKMEIER						
	EXPIRES:	10/2016	· · · · · · · · · · · · · · · · · · ·	· · · ·				
	SIGNATURE:							

REMARKS

UNITED STATES DEPARTMENT OF THE INTERIOR BUREAU OF LAND MANAGEMENT



CREDIT CARD PAYMENT For Mining Claim Maintenance Fee

TELEPHONE SUBMISSION - ACCURACY OF THE RELOWNER			
TELEPHONE SUBMISSION - ACCURACY OF THE BELOW INFORM	MATION IS THE RESPONSIBILIT	Y OF THE	CLAIMANT/OWNER
ADDRESS PO 1318			
CITY Westport			
PHONE # 360 - 268.1712	STATE <u>UPA</u>	ZIP	98595
Other (Include Name and Mailin	ng Address);		
AMC NUMBER			
411899 CLAIM/SITE NA	1.1		
Putchm	an #3		
	DATE STAMP		
# of Claim/Site	SAIG STAMP		
			, and a
x 140.00 Each			1795 Salan anginta
	1	n <u>pre</u>	関ロアロ
x 140.00 Each 140 Total Charged <u>NUH</u> (NITTALS)	1	n <u>pre</u>	ELI AZ STAT
x 140.00 Each 140 Total Charged <u>NUH</u> (NITTALS)	1	n <u>pre</u>	
x 140.00 Each 140 Total Charged <u>NUH</u> (INITIALS)	1	AUG 15 A 9:	
x 140.00 Each 140 Total Charged <u>NUH</u> (INITIALS)		n <u>pre</u>	EIVED
x 140.00 Each 140 Total Charged MUH (INITIALS) RECEIPT # 2855862	LINA WILLIA	AUG 15 A 9-3	
x 140.00 Each 140 Total Charged <u>NUH</u> (NITTALS)	LINA WILLIA	AUG 15 A 9-3	

United States Department of the Interior Bureau of Land Management LANDS/RECREATION & PLANNING ONE N CENTRAL AVE PHOENIX, AZ 85004 -2203 Phone: 602-417-9200

Receipt

No:

2855862

Transaction #: 2941656 Date of Transaction: 08/15/2013

CUSTOMER:

MIKE STRUCKMEIER PO BOX 1318 WESTPORT,WA 98595-1318 US

LINE #	QTY	DESCRIPTION	REMARKS	UNIT PRICE	TOTAL	
1	1.00		MAINT 2014/1	- n/a -	140.00	
	TOTAL: \$14					

	PAYMENT INFORMATION						
NOTE: It	NOTE: Items will appear on credit card statement as "Bureau of Land Mgmt CO".						
1	AMOUNT:	140.00	POSTMARKED: N/A				
	TYPE:	CREDIT CARD	RECEIVED: 08/15/2013				
	NAME:	STRUCKMEIER, MIKE PO BOX 1318 WESTPORT WA 98595-1318 US					
	CARD NO:	XXXXXXXXXXXX3622	AUTH CODE: 045374				
	NAME ON CARD:	MICHAEL F STRUCKMEIER					
	EXPIRES:	10/2013					
	SIGNATURE:						

REMARKS

UNITED ST......S DEPARTMENT OF THE INTERIOR BUREAU OF LAND MANAGEMENT

.

,

Amc 411899

CREDIT CARD PAYMENT For Mining Claim Maintenance Foe

TELEPHONE SUBMISSION			
NAME Mike. ADDRESS Dot CITY West Po PHONE # 360	ACCURACY OF THE SELOW INFORM STRUCK MU BX 1318 RT - 268 1712	ATION IS THE RESPONSIBILITY ELER STATE WR	OF THE CLAIMANT/OWNER
	Above address Other (include Name and Mailing	Address);	
AMC NUMBER 411899	CLAIM/SITE NAI	man # 3	
1 \$ of Claim/s < 140.00 Each \$ 140 Total Charge	ed SC (NITTALS)	DATE STAMP PHOENIX, AR	
ECEIPT 1 26438		ALLED INTO CO	A IN: 59
CATE	MITIALS	VERIFIED	

United States Department of the Interior Bureau of Land Management LANDS/RECREATION & PLANNING ONE N CENTRAL AVE PHOENIX, AZ 85004 -2203

Phone: 602-417-9200

No:

2643848

Receipt

Transaction #: 2724589 Date of Transaction: 08/29/2012

CUSTOMER:

MIKE STRUCKMEIER PO BOX 1318 WESTPORT,WA 98595-1318 US

LINE #	QTY	DESCRIPTION	REMARKS	UNIT PRICE	TOTAL
1	1.00	·	MAINT (1) 2013	- n/a -	140.00
			ΤΟΤΑ	L:	\$140.00

	PAYMENT INFORMATION							
NOTE: Ite	NOTE: Items will appear on credit card statement as "Bureau of Land Mgmt CO".							
1	AMOUNT:	140.00	POSTMARKED:	N/A				
	TYPE:	CREDIT CARD	RECEIVED:	08/29/2012				
		STRUCKMEIER, MIKE PO BOX 1318 WESTPORT WA 98595-1318 US						
	CARD NO:	XXXXXXXXXXX3622	AUTH CODE:	05598A				
	NAME ON CARD:	MIKE F STRUCKMEIER						
	EXPIRES:	10/2013						
	SIGNATURE:			č				

REMARKS

United States Department of the Interior Bureau of Land Management BUSINESS & SUPPORT SVCS DIV ONE N CENTRAL AVE SUITE 800 PHOENIX, AZ 85004 -4427 Phone: (602) 417-9200

Receipt

No:

3377902

Transaction #: 3476154 Date of Transaction: 08/26/2015

CUSTOMER:

MICHAEL F STRUCKMEIER BOX 1318 WESTPORT,WA 98595 US

LINE #	QTY	DESCRIPTION	REMARKS	UNIT PRICE	TOTAL
1	1.00	LOCATABLE MINERALS / MINING CLAIMS- NOT NEW-UNADJUD,ONE AUTH NO. ONLY / MINING CLAIM MONEY RECEIVED CASES: AMC411899/\$155.00		- n/a -	155.00
			TOTA	AL:	\$155.00

, PAYMENT INFORMATION								
NOTE: It	NOTE: Items will appear on credit card statement as "BLM O Mining Claim".							
1	AMOUNT: 155.00 POSTMARKED: N/A							
	TYPE:	CREDIT CARD	RECEIVED:	08/26/2015				
		MICHAEL F STRUCKMEIER						
		BOX 1318 Westport wa 98595 US						
	CARD NO:	XXXXXXXXXXXX0361	AUTH CODE:	08981A				
	NAME ON CARD:	MICHAEL F STRUCKMEIER						
	EXPIRES:	10/2016						
	SIGNATURE:							

REMARKS

NOTICE!!

These documents have been scanned!

Do not place un-scanned documents beneath this notice!

Do not remove this notice from this file!

GPO Jacket No. 560-102 Print Order 61540 Rise Business Services, LLC Job=AZ15 5/16/2019

Box Number= AZ15054

Claim Begin-End: AMC411899-AMC411899

6 Location Notices-Amendments and Supporting Documents



AZ15054-3 AMC411759-AMC412495

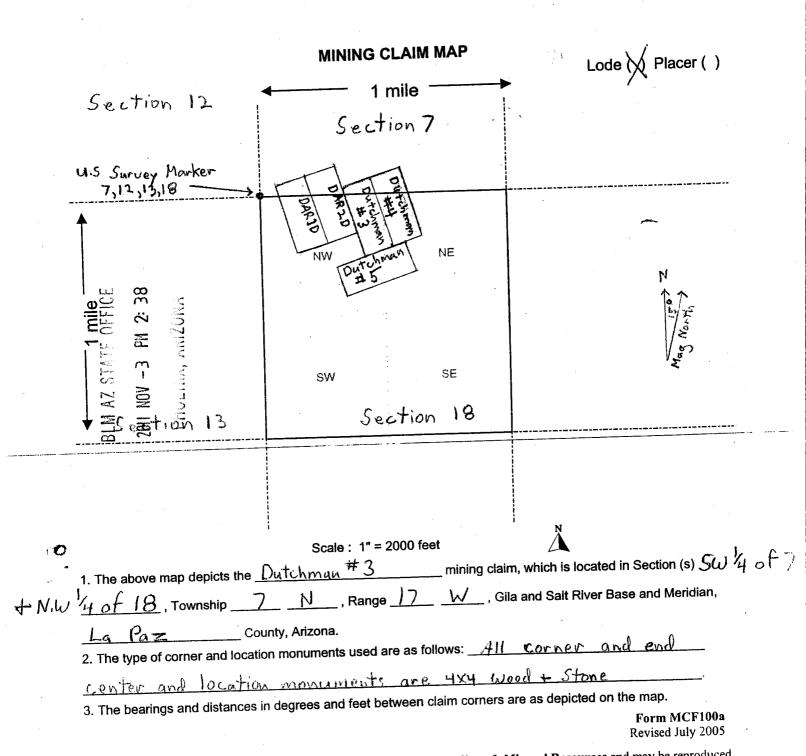
DATA ENTERED DEC. 07 2011 PB	GEO Checked by DEC 07 2011 13
LEAD SERIAL NUMBER AMC 411899	thru AMC
# OF CLAIMS & TYPE	CHARGES
# LODE	Location Fee @ $34 = $
# PLACER	Processing Fee @ \$15 = _\$
# ASSOCIATION PLACER	Maintenance Fee @ \$140 = _\$
# MILL SITE	Overage (+) \$
# TUNNEL SITE	Shortage (-) \$
	Other Fees \$
	TOTAL \$
ARE THERE ENOUGH LOCATORS? Yes () No ()	
DOCUMENTS RECEIVED VIA -	TIMELY FILED?
Over-the-Counter () Mail (1)	Yes (/) No ()
LEGAL DESCRIPTION - T TN R	$W_{\text{sec}} / \mathcal{C} / \mathcal{C}$
T R	SEC
T R	SEC
T R	SEC
BLM () FOREST SERVICE ()	SUBJ TO PL 359: Yes () No ()
WILDERNESS AREA: No () Yes ()	
SPLIT ESTATE - N/A () SX () PX () SRHA	
Proper Notice Filed if Located on SHRA Lo	ands? N/A () Yes () No ()
RECONVEYED MINERALS ON BLM LANDS REQUIRE O	
Open to Entry on:	N/A ()
	ID () PVT MINERALS () WITHDRAWN LANDS ()
Claimant acknowledges that portions of the followi	ing claims(s) site(s) may be void or voidable.

Mike Struckmeier P.O. Box 1318 Westport Wa. 98595

2011 - 04573 - per mike S. 2011 - 3 m 12/28 [11 Pase 1 of 3 m 12/28 [11 Requested By: Mike Struckmeier SHELLY D BAKER, RECORDER DFFICIAL RECORDS OF LA PAZ COUNTY, AZ 10-31-2011 11:36 AM Recording Fee \$14.00

			8LN 2011
LOCATION NOTICE FOR LODE MINING CLAIM		C _{ice} Project	NON AT
NOTICE IS HEREBY GIVEN that the <u>Dutchman</u> #3	BLM	41. 	
by <u>Mike Struckmeien Ring</u> whose current mailing address is <u>P.O. Box</u> 1318	Date Stamp	JEHIN, ARIZONA	PM 2: 38
Westport Wa 98595			
The general course of this claim is $N_1 W_2$ to $S_1 E_1$	and it is situated in	La Pa	3.0
County, Arizona. This claim is 1500 feet in length and <u>60</u>	20 feet in wi	dth This c	
rom the location monument on which this location notice is posted appr			
ecterly direction to the \underline{SW} end line and $\underline{1500}$ feet in a	N k/ directi	_ leet in a	1
$N_{i}W_{j}$ end line. This claim is marked by six monuments, one at e			
and line of the claim.		at the cel	nter of each
he location monument on which this notice is posted is situated within a	Section 18	Township	7
N_, Range, Gila Salt River Base and Meridian, Arizo	ona and this claim e	ncompass	es portions
f the following quarter section (s), section (s), Township (s) and Range			
Township 7N, Range 17W			,
ila Salt River Base and Meridian, Arizona.			
he locality of this claim with reference to some natural object or perman	nent monument and	additional	information
any) concerning its locality are as follows: Aprox, 2 miles i			
ouse Ariz. in Sections 7+18 Township 7 N, R	anar 17W.	ANNOV	1800 F
a <u>easterly direction</u> from U.S. Survey Marks contiguous with the eastside of claim CAR2 ATED AND POSTED on the ground this <u>31st</u> day of <u>Octobe</u>	ev 7,12,13,18.	The A	1.W side
DCATOR (A) Mito Ct. Manual In	ling		
Mits Atristoman 12/28/11 1/0 B	nie Ring Address. Pax 803 Port, WA 98595		MCF100 July 2005

This form is available from the Arizona Department of Mines & Mineral Resources and may be reproduced.



This form is available from the Arizona Department of Mines & Mineral Resources and may be reproduced.

RUN TIME: 06:40 AM

Adm State: AZ

UNITED STATES DEPARTMENT OF INTERIOR BUREAU OF LAND MANAGEMENT GEOGRAPHIC REPORT WITH LAND Sorted by Meridian Township Range

Serial Number:	AZA	033154	
Total Case Acres:		0.050	

<u>Casetype</u>	<u>Case Disp</u>	14	0070N	0170W <u>Sect</u>	<u>Sur Typ</u> <u>Sur Num</u> <u>Suff</u>	<u>Subdivision</u>	Act Pend
380913	AUTHORIZED			018	MNR	E2NENW;	

DEPARTMENT OF INTERIOR BUREAU OF LAND MANAGEMENT

Input Parameters for Geographic Report with Land

System Id = CR

Admin State = AZ

Geo State = AZ

Casetype Begins With

Case Disp Txt = AUTHORIZED, CANCELLED, EXPIRED, PENDING, REJECTED, RELINQUISHED, WITHDRAWN

Mer Twp Rng =

Section =

Mtrs = 14 0070N 0170W 007, 14 0070N 0170W 018, 14 0070N 0170W 999

Commodity =

Commodity Txt =

Pending Org =

Pend Org Decode =

Total Rows Returned:

1

NO WARRANTY IS MADE BY BLM FOR USE OF THE DATA FOR PURPOSES NOT INTENDED BY BLM

TOWNSHIP 7 NORTH RANGE 17 WEST OF THE GILA AND SALT RIVER MERIDIAN, ARIZONA

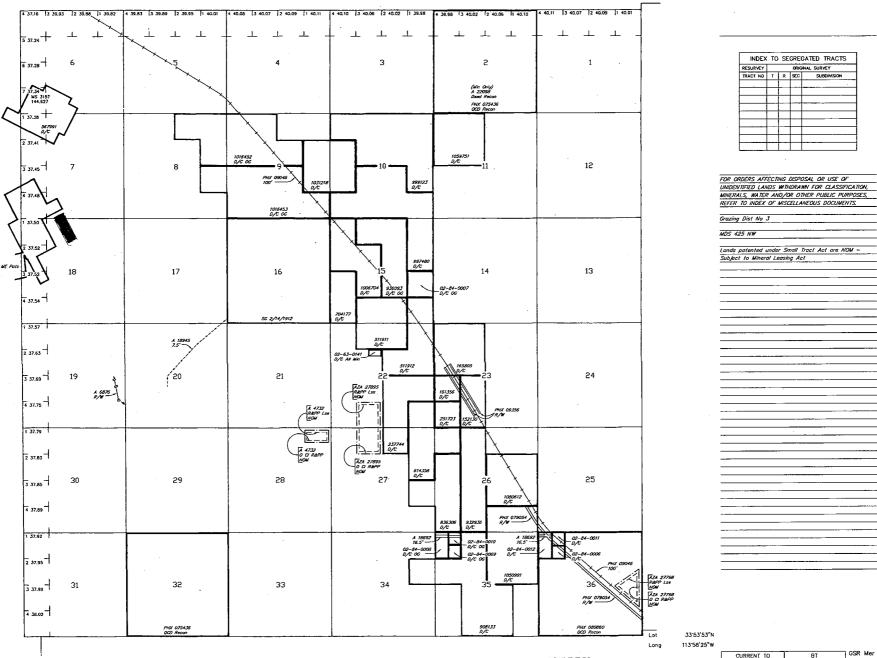
LA PAZ COUNTY LAKE HAVASU FIELD OFFICE


STATUS OF PUBLIC DOMAIN LAND AND MINERAL TITLES

1 1

ORIGINAL SURVEY

SUBDIMSION





SCALE in chains 10 20 30 10 5 0 600 T

ureou's Record of Title, onc display of the toenship sur it reflect tille changes whi-movement

CURRENT TO	87	GSR	Mer
5-29-2009	PV	т_	7 N
		R	17 W